VAN NESS-UDC

COMMERCIAL CORRIDOR ENHANCEMENT STUDY



CONNECTICUT AVENUE NW WASHINGTON, DC

JUNE 2011

PREPARED FOR:

NATIONAL CAPITAL REGION TRANSPORTATION PLANNING BOARD OF THE METROPOLITAN WASHINGTON COUNCIL OF GOVERNMENTS

DISTRICT OF COLUMBIA OFFICE OF PLANNING (OP)

PREPARED BY:

RHODESIDE & HARWELL

LANDSCAPE ARCHITECTURE & PLANNING







ACKNOWLEDGEMENTS

The Van Ness-UDC Metro Commercial Corridor Enhancement Study was funded by a 2011 Metropolitan Washington Council of Governments Transportation Land-use Connections Grant to the District of Columbia Office of Planning (DCOP). During the study, DCOP sought the active involvement and participation of DC government agencies, officials, area residents, property owners, ANC Commissioners and the University of the District of Columbia.

CITY OFFICIALS

Vincent Gray Mayor, District of Columbia

Mary Cheh Council Member, Ward 3

Advisory Neighborhood Commission ANC 3F:

- •3F01 Adam Tope
- •3F02 Karen Perry
- •3F03 Karen Beiley
- •3F04 Tom Whitley
- •3F05 Roman Jankowski
- •3F06 Cathy Wiss
- •3F07 Bob Summersgill

Harriet Tregoning
Director, DC Office of Planning

Geraldine Gardner Associate Director, DC Office of Planning

PROJECT MANAGEMENT STAFF

Office of Planning Andrea Limauro, Neighborhood Planning Coordinator, Ward 3

Consultants:

Rhodeside & Harwell, Incorporated Landscape Architecture & Planning Elliot Rhodeside, FASLA, Director Deana Rhodeside, Ph.D., Director Lucas Bonney, RLA, Landscape Architect

SPECIAL THANKS TO:

A special thanks to Sarah Crawford at the Metropolitan Washington Council of Governments for her guidance and support. Thanks to the DDOT and DDOE staff that have provided input and comments throughout the Study process.

Thank you as well to all of the University of the District of Columbia (UDC) administrators, Department of Architecture staff, and students who actively participated in the conceptual design and community outreach processes. A very special thanks to the following:

- •Ralph Belton, Chairperson, UDC Division of Urban Architecture and Community Planning
- •Wanda Briscoe, UDC Architecture Student
- •Jill W. Comstock, UDC Architecture Student
- •Carlos M. Diaz, UDC Architecture Student
- •Ameer S. McCall, UDC Architecture Student



CONTENTS

IN	ACKNOWLEDGEMENTS
CI	HAPTER 1: INVENTORY & ANALYSIS INVENTORY & ANALYSIS
CI	HAPTER 2: OPPORTUNITIES LOW IMPACT DEVELOPMENT (LID) OPPORTUNITIES. 23 STREETSCAPE & PLAZA OPPORTUNITIES. 28 AREA "A" OPPORTUNITIES 30 AREA "B" OPPORTUNITIES 32 AREA "C" OPPORTUNITIES 34 STREETSCAPE & PLAZA PRECEDENT IMAGES 36
CI	HAPTER 3: GUIDELINES & RECOMMENDATIONS LID STREETSCAPE IMPROVEMENT PLAN 41 LID STREETSCAPE TYPE 1. 44 LID STREETSCAPE TYPE 2 46 LID STREETSCAPE TYPE 3 48 SIDE STREET IMPROVEMENTS PLAN 50 PRIVATE PLAZA IMPROVEMENTS PLAN 58 CORRIDOR IMPROVEMENTS SUMMARY PLAN 70
AI	COMMENTS FROM STAKEHOLDER MEETING #1

INTRODUCTION

The Van Ness-UDC Metro Commercial Corridor Enhancement Study was funded by a 2011 Transportation/Land-Use Connections Technical Assistance Grant received by the District of Columbia Office of Planning (DCOP). The project was funded by the National Capital Region Transportation Planning Board of the Metropolitan Washington Council of Governments, who retained Rhodeside & Harwell, planners and landscape architects, to collaborate with DCOP staff and community stakeholders on this study.

PROJECT LOCATION

The project area comprises a segment of Connecticut Avenue, NW, bounded by Albemarle Street to the north and Tilden Street to the south. The project area extends one block to both the east and west of Connecticut Avenue in order to incorporate the adjacent side streets. See the Project Location Map (right).

PURPOSE OF THE PROJECT

Several earlier planning studies, including in particular the Neighborhood Sustainability Indicators Pilot Project (NSIP), identified specific issues voiced by residents within the project area. Issues include:

- > Poor pedestrian safety at crosswalks
- > Interrupted pedestrian and bicycle accessibility
- > Lack of pervious surfaces
- > Unfriendly and unattractive public spaces
- > Mediocre architecture

In addition, the recently updated 2010 Comprehensive Plan identifies several policy recommendations that are relevant to public space and streetscape design within the District of Columbia. The current study responds to some of these streetscape policy initiatives. A full listing of these policies is located in the Appendix of this report.



PROJECT LOCATION

STUDY BOUNDARY

PROJECT AREA



HEALTHY STREAM BANK ALONG SOAP STONE CREEK (below 29th Street NW and Audubon Terrace NW)



EXISTING SOAP STONE CREEK OUTFALL (untreated stormwater discharge from streetscape)



SOAPSTONE VALLEY PARK: EVIDENCE OF SEVERE EROSION



SOAPSTONE VALLEY PARK: EVIDENCE OF SEVERE EROSION



FENWICK BRANCH TRIBUTARY OF ROCK CREEK (untreated stormwater discharge carries trash from streetscape)

PURPOSE OF THE PROJECT (continued)

At the beginning of the study, the project team posed the following questions:

Q1: How can innovative Low Impact Development (LID) designs be incorporated along the retail strip and in recessed plazas to enhance the visual appeal of the existing architecture as well as the shopping experience?

Q2: What design standards could be adopted to make the retail strip more attractive?

Q3: What kind of bicycle and pedestrian infrastructure can be created to improve residents' access to Metro and to the corridor's various retail establishments?

Q4: How can the University of the District of Columbia's plaza on Connecticut Avenue be redesigned with Low Impact Development (LID) technologies so as to reduce stormwater related pollution, while better serving as an appropriate entrance to the campus and a central meeting place for the community?

Severe erosion in the adjacent Soapstone Valley Park has been caused over time by the over-abundance of stormwater surface runoff from adjacent streets, sidewalks, and plazas within the Van Ness-UDC Connecticut Avenue Study Area and beyond. Evidence of this erosion can be seen in the existing photos (left). The image at the top illustrates what a healthy stream valley looks like. The application of LID streetscape techniques along the Connecticut Avenue corridor could be a major solution to the erosion problem.

The US Environmental Protection Agency (EPA) defines Low Impact Development (LID) as an "approach to land development (or re-development) that works with nature to manage stormwater as close to its source as possible. LID employs principles such as preserving and recreating natural landscape features, minimizing effective imperviousness to create functional and appealing site drainage that treat stormwater as a resource rather than a waste product. There are many practices that have been used to adhere to these principles such as bioretention facilities, rain gardens, vegetated rooftops, rain barrels, and permeable pavements. By implementing LID principles and practices, water can be managed in a way that reduces the impact of built areas and promotes the natural movement of water within an ecosystem or watershed. Applied on a broad scale, LID can maintain or restore a watershed's hydrologic and ecological functions. LID has been characterized as a sustainable stormwater practice by the Water Environment Research Foundation and others."

(Source: US Environmental Protection Agency (EPA) Website: www.epa.gov)

PURPOSE OF THE PROJECT (continued)

Introducing LID techniques to the corridor will not only benefit the community's enjoyment of the streetscape but, more importantly, will improve the environmental health of the local watershed, the Potomac River, and the Chesapeake Bay.

Therefore, the main purpose of this study has been to investigate ways to improve the streetscape environment along this section of Connecticut Avenue, NW, through the application of LID techniques and principles. The guidelines & recommendations provided in this report directly reference the Public Realm Design Manual (PRDM), which was developed by The District Office of Planning (OP) and District Department of Transportation (DDOT). The PRDM is a "summary of the District of Columbia regulations and specifications for the design of public space elements." (PRDM, June 2010).

This study does not provide detailed streetscape design or construction documentation. In addition, this study does not recommend specific furnishings, paving materials, or plant species. The final recommendations presented at the end of this report are suggestions only, and are not intended to be built as shown.

Depending on funding and other considerations, this document will be used to guide either the development of a single corridor-wide streetscape construction project, or the development of several LID demonstration projects. This study will also guide the design review of private sector streetscape improvements.

PROJECT GOALS

The following goals were used at the first community meeting to inspire the discussion of a vision for the Connecticut Avenue corridor:

- > Explore LID design techniques and identify implementation opportunities along the corridor in order to create a more sustainable urban environment.
- > Provide recommendations for revitalizing public spaces along the corridor in an effort to encourage community gathering, stimulate pedestrian activity, and increase retail use.
- > Establish streetscape typologies that will improve the identity and aesthetic quality of the corridor.
- > Improve pedestrian and bicycle connections between the Van Ness-UDC Metro station, existing businesses, and adjacent communities and institutions.

COMMUNITY PROCESS

The study process was informed by the following meetings with stakeholders, students and the public:

Meeting #1 - February 8th, 2011:

Steering Committee & Stakeholders Kick-off

Meeting #2 - March 14th, 2011:

Charrette Concept Development with Steering Committee, Residents, Stakeholders & Students

Meeting #3 - April 13th, 2011:

Work Session with UDC Students to refine the preferred concept

Meeting #4 - April 27th, 2011:

Public Open House with Steering Committee, Residents, Stakeholders & Students

The primary message received from the meetings with stakeholders, community members, and students was to improve the safety along the corridor and the quality of public spaces, while also improving the overall sustainability of the public realm. A full summary of all meeting comments is provided in the Appendix.

SUMMARY OF DESIGN APPROACH

The following is an overview of what was discovered during the corridor study process and how it was translated into a clear design approach.

The Van Ness-UDC Connecticut Avenue corridor is comprised of several plazas, broad streetscapes, and large intersections. Due to the corridor's close proximity to Soapstone Valley Park, which eventually drains to Rock Creek, the Potomac River, and the Chesapeake Bay, this study has focused on identifying ways that Low Impact Development (LID) can provide the basis for design improvements along the corridor. With an abundance of impervious pavement within the public right-of-way (ROW), there is great opportunity to showcase the potential for employing LID techniques and initiatives along this corridor.

In the Guidelines & Recommendations section of the report, the design team has identified specific areas where these improvements can be made.

CHAPTER 1

INVENTORY & ANALYSIS

CHAPTER 1:

INVENTORY & ANALYSIS

The Inventory & Analysis Chapter identifies the most important physical and environmental elements found within the corridor. Throughout the process of documenting each existing condition category, the team identified the areas that are critical to change in order to improve stormwater management and upgrade the overall corridor streetscape. Most of the information was acquired from aerial photography analysis, site visits, DC Government database information, and previous planning studies.

Inventory & Analysis Maps:

- 1. Hardscape (Impervious Surfaces)
- 2. Softscape (Pervious Surfaces)
- 3. Topography & Hydrology
- 4. Transportation & Pedestrian Mobility
- 5. Metrorail Infrastructure (Underground)
- 6. Streetscape Character

Inventory & Analysis Maps Summary:

As apparent in the Hardscape Map (right), there is an overabundance of impervious surfaces along the corridor. In contrast, the Softscape Map (next page) reinforces the lack of pervious surfaces mainly within the civic core area, which allows more runoff to quickly flow unchecked into the stormwater system and onto the waterways of Soapstone Valley Park. In addition, the rolling topography and steep slopes, as indicated on the Topography & Hydrology Map (page 17), results in even faster runoff during heavy rain events. The combination of these conditions creates a greater risk for erosion in the adjacent stream valley.

The remaining three maps document existing pedestrian conditions, Metrorail underground infrastructure, and general streetscape character along the corridor. This information helped to inform the development of the "streetscape & plaza opportunity areas", which are detailed in the next chapter.



HARDSCAPE [IMPERVIOUS SURFACES]

KEY:

- **EXISTING BUILDING**
- IMPERVIOUS SURFACE (HARDSCAPE)
- DRIVE WAY / PARKING LOT
- ROADWAY



SOFTSCAPE [PERVIOUS SURFACES]

KEY:

- EXISTING TREE CANOPY
- TURF / GROUNDCOVER / LOW SHRUBS
- **O** EXISTING GREEN ROOF



TOPOGRAPHY + HYDROLOGY

KEY:

ROADWAY: DIRECTION OF DRAINAGE FLOW

PLAZA / SIDEWALK: DIRECTION OF DRAINAGE FLOW

+HP ELEVATION: HIGH-POINT
+LP ELEVATION: LOW-POINT

PERVIOUS SURFACE: MORE H2O INTERCEPTION, COLLECTION & FILTRATION

IMPERVIOUS SURFACE: LESS H2O INTERCEPTION, COLLECTION & FILTRATION



TRANSPORTATION + PEDESTRIAN MOBILITY

KEY:

- → FUTURE BICYCLE BOULEVARD
- → EXISTING SIGNED BIKE ROUTE
- SIGNALIZED INTERSECTIONS
 [WITH PEDESTRIAN COLLISIONS]
- METRORAIL LINE (UNDERGROUND)
- M METRORAIL STATION
- BUS ROUTE
- BUS STOP

(Source: RCWII Livability Study)

- BUS ROUTE (TEMPORARILY DISCONTINUED)
- BUS STOP (TEMPORARILY DISCONTINUED)
- EXISTING PAVING / SIDEWALK
- EXISTING PLANTING



METRORAIL INFRASTRUCTURE [UNDERGROUND]

KEY:

METRORAIL TUNNEL

METRORAIL STATION

METRO ELEVATOR

METRO AIR VENTS (WITH VENT SHAFT)

METRO SUBSTATION (WITH EASMENT)



EXISTING STREETSCAPE CHARACTER

KEY:

20

CORPORATE CAMPUS

RESIDENTIAL

CIVIC PLAZA

RETAIL PLAZA / STRIP

■ NEIGHBORHOOD OFFICE

■ NEIGHBORHOOD MIXED-USE OFFICE / COMMERICAL

RETAIL PLAZA STRIP







CORPORATE CAMPUS



MEIGHBORHOOD OFFICE







NEIGHBORHOOD SHOPS / RESTAURANTS













CIVIC PLAZA











RESIDENTIAL









CHAPTER 2

OPPORTUNITIES

The Opportunities Chapter merges the various layers of information collected in the Inventory & Analysis Chapter and identifies the specific areas along the corridor that represent potential streetscape improvement sites.

This chapter is divided into two sections:

- 1) Low Impact Development Opportunities; and
- 2) Streetscape & Plaza Opportunities.

CHAPTER 2: OPPORTUNITIES LOW IMPACT DEVELOPMENT (LID) OPPORTUNITIES

The LID Opportunity Areas map (right) illustrates the direction of surface water runoff as initially shown on the Existing Conditions Map: Topography + Hydrology. This map also indicates the locations where water runoff could be intercepted, collected, and then filtered before it enters the stormwater piping system that leads to the Soapstone Valley Park and, eventually, to Rock Creek and the Potomac River.

All of the LID Opportunity Areas for Stormwater Interception are located within the Connecticut Avenue right-of-way, which is owned and maintained by the District of Columbia. Therefore, it is required that all stormwater runoff be collected from publicly owned space, which includes the 1) "public parking" area; 2) sidewalk area; and 3) tree box / furnishing area, as defined in the Public Realm Design Manual (June 2010).

The precedent images on the following pages show various techniques and types of LID streetscape installations in a variety of urban settings. Specific LID recommendations are provided in the next Chapter.



LID OPPORTUNITY AREAS

- ROADWAY: DIRECTION OF DRAINAGE FLOW
- PLAZA / SIDEWALK: DIRECTION OF DRAINAGE FLOW
- +HP ELEVATION: HIGH-POINT
- +LP ELEVATION: LOW-POINT
- PERVIOUS SURFACE: MORE H2O INTERCEPTION, COLLECTION & INFILTRATION

IMPERVIOUS SURFACE: LESS H2O INTERCEPTION, COLLECTION & INFILTRATION

PAVING / SIDEWALK BUILDING ROOF DRIVEWAY / PARKING LOT ROADWAY

POTENTIAL LOCATION FOR LID STORMWATER INSTALLATION [INTERCEPTION, COLLECTION & INFILTRATION]

RAIN GARDENS, RUNNELS, AND STORMWATER DISPLAYS











STORMWATER INTEGRATED WITH ARCHITECTURE









STORMWATER LID STREETSCAPES
















PRECEDENT IMAGES: LID STORMWATER FEATURES



PRECEDENT IMAGES: LID STORMWATER FEATURES

CHAPTER 2: OPPORTUNITIES STREETSCAPE & PLAZA OPPORTUNITIES

Parallel to identifying specific LID opportunities along the corridor, the team developed three (3) streetscape typology opportunity areas, which are shown on the Streetscape Typology Opportunity Areas map (right). These typologies were developed using the Existing Streetscape Character Map, which initially categorized the study area into diverse architectural themes, streetscape types, and spatial uses.

These streetscape typologies or "themes" can help to guide and organize future LID improvements, while creating a clear and unified corridor identity. The next few pages document the specific opportunities and issues found within each area.

The streetscape and plaza opportunities exercise gave the team a better understanding as to which types of LID streetscape improvements were appropriate to the character and context of each area.



STREETSCAPE TYPOLOGY OPPORTUNITY AREAS





AREA A: EXISTING STREETSCAPE PHOTOS





TILDEN STREET (WEST) AREA A: EXISTING INTERSECTION PHOTOS

VAN NESS STREET (WEST) **UPTON STREET (EAST)**



VAN NESS STREET (EAST)



AREA A: "CORPORATE CAMPUS / RESIDENTIAL" OPPORTUNITIES



AREA A: EXISTING CONDITIONS - CROSS SECTION #A-1

SUMMARY:

AREA 'A' STREETSCAPE OPPORTUNITIES

This southern-most portion of the study area is defined by large shade trees, narrow sidewalks, corporate park space, a variety of homes, neighborhood schools and small businesses. The existing photos and cross section help to illustrate these qualities.

Due to the abundance of large existing trees, opportunities for re-structuring the streetscape to help improve stormwater quality are somewhat limited.

Streetscape Opportunities for Area 'A' include:

1) Improving plantings and grading within the existing tree strip. The existing compacted lawn areas between the sidewalk and curb allow water to flow unchecked into the stormwater catch basins along Connecticut Avenue. By replacing the existing lawn in the tree strip with groundcover plants and carefully re-grading the soil with a concave cross section (to collect water), water runoff could be slowed and infiltrated into the groundwater table before entering the stormwater system.

These ideas are explained and illustrated further in Chapter 3: Guidelines & Recommendations.



AREA B: EXISTING STREETSCAPE PHOTOS





VAN NESS STREET (WEST)



WINDOM PLACE (WEST)



VEAZEY TERRACE (WEST)



VAN NESS STREET (EAST)



WINDOM PLACE (EAST)



VEAZEY TERRACE (EAST)

AREA B: EXISTING INTERSECTION PHOTOS

SUMMARY: AREA 'B' STREETSCAPE OPPORTUNITIES

The central portion of the study area is defined by large plazas, broad sidewalks, the Metrorail station entrances, various office buildings, restaurants, and retail establishments. The existing photos and cross section help to illustrate these qualities.

Most of the impervious pavement within the study corridor occurs within this area. Therefore, there is great opportunity for improvement using LID techniques in this area.

Opportunities for Area 'B' include:

- 1) Increase tree planting and LID planting areas along Connecticut Avenue in order to allow stormwater runoff to be intercepted and filtered before continuing into the stormwater system.
- 2) Increase streetscape furnishings and elements at existing plazas and along sidewalks in order to create a more attractive shopping environment for visitors and residents.



AREA B: EXISTING CONDITIONS - CROSS SECTION #B-1 AT UDC PLAZA (LOOKING NORTH)













AREA C: EXISTING STREETSCAPE PHOTOS







WINDOM PLACE (WEST)

WINDOM PLACE (EAST)

YUMA STREET

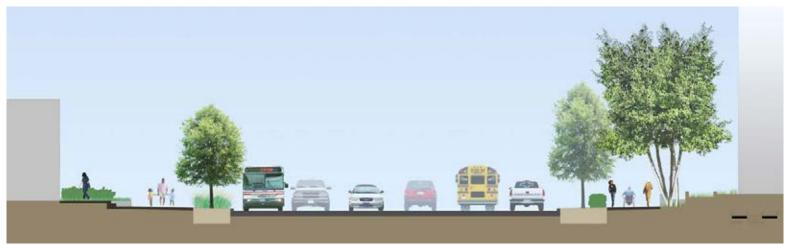


ALBEMARLE STREET

AREA C: EXISTING INTERSECTION PHOTOS



AREA C: "RETAIL / MIXED-USE STREETSCAPE" OPPORTUNITIES



AREA C: EXISTING CONDITIONS - CROSS SECTION #C-1



AREA C: EXISTING CONDITIONS - CROSS SECTION #C-2

SUMMARY:

AREA 'C' OPPORTUNITIES

The northern portion of the study area is defined by small shops, a hotel, schools, and various large residential buildings. The existing photos and cross section help to illustrate these qualities.

Opportunities for Area 'C' include:

- 1) Increase tree planting and LID planting areas along Connecticut Avenue in order to allow stormwater runoff to be intercepted and filtered before continuing into the stormwater system.
- 2) Create a continuous tree planting strip along Connecticut Avenue.
- 3) Increase streetscape furnishings and elements at existing plazas and along sidewalks in order to create a more attractive shopping environment for visitors and residents.

These ideas are explained further in Chapter 3: Guidelines & Recommendations.

CHAPTER 2: OPPORTUNITIES STREETSCAPE & PLAZA PRECEDENT IMAGES

During the development of the Corridor-wide Opportunities, the team collected various precedent images of successful streetscapes, parks, and LID installations in urban settings as a way to illustrate the great potential for the Connecticut Avenue corridor.


























PRECEDENT IMAGES: URBAN PLAZA ELEMENTS



PRECEDENT IMAGES: STREETSCAPE ELEMENTS



PRECEDENT IMAGES: WATER, PLANTS & ART FEATURES

CHAPTER 3

GUIDELINES & RECOMMENDATIONS

The Guidelines & Recommendations Chapter organizes the corridor into three distinct improvement plans:

- 1) LID Streetscape Improvements Plan
- 2) Side Street Improvements Plan
- 3) Private Plaza Improvements Plan

All recommended improvements are then summarized in the Corridor Improvements Summary Plan at the end of this chapter.

CHAPTER 3: GUIDELINES & RECOMMENDATIONS LOW IMPACT DEVELOPMENT (LID) STREETSCAPE IMPROVEMENTS PLAN

All recommended LID Streetscape Types (1, 2, and 3) are located within the public right-of-way (ROW) and are summarized on the pages that follow. Each LID streetscape type was determined based on the following conditions:

- 1. The existing dimensions of the streetscape and public space available
- 2. The condition, size, and number of existing shade trees
- 3. The existing topography and location of stormwater drains
- 4. The existing streetscape character

Additional illustrations and details of each LID Streetscape Type are provided on the pages that follow. Please note that all sidewalk paving materials, planting materials, and furnishing types referenced in this report are for illustrative purposes only. Specific material types selected for this corridor shall conform to all DDOT Streetscape Standards. During this study's process, London Pavers were selected as the preferred paving material for this study area (commercial areas only). Any changes or omissions to this selection in the future shall be reviewed and approved by DDOT.

EXISTING TREES TO BE PRESERVED

All existing street trees (except those that are diseased or dead) are recommended to be preserved and protected. Some small street trees may need to be removed in locations where LID Stormwater Infiltration Plantings are recommended (See Streetscape Type "A", page 44). All proposed street tree locations are shown on the LID Streetscape Plan Enlargements in the pages that follow.

PLAN KEY:

- STREETSCAPE TYPE 1: TREE PIT PLANTING EXTENSIONS See pages 44-45 for details
- STREETSCAPE TYPE 2: BIO-INFILTRATION PLANTING (LID) See page 46 for details
- STREETSCAPE TYPE 3: IMPROVED GROUNDCOVER (IN TREE STRIP) See page 47 for details
- ||||||||| STREETSCAPE TYPE 3: IMPROVED PLANTS (RESIDENTIAL LANDSCAPE)
- EXISTING TREES TO BE PRESERVED



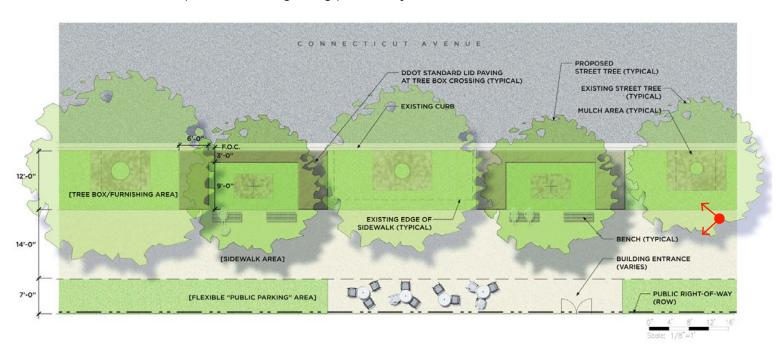
LID STREETSCAPE IMPROVEMENTS PLAN

LID STREETSCAPE TYPE 1

Streetscape Type 1 is applied to areas where existing trees prevent the full excavation that is needed for advanced constructions of LID bio-filtration tree plantings (as is illustrated by Streetscape Type 2). The Type 1 plan enlargement (below) recommends the planting of additional street trees, in some cases between existing street trees, yet still conforming to standard tree spacing as stated in the Public Realm Design Manual. Furthermore, the addition of groundcover or low shrubs within the tree box area will help to intercept stormwater on its way to the stormwater system.

The existing conditions photo (top right) illustrates the abundance of paving that currently exists between street trees. The conceptual visualization (bottom right) shows an increase in the amount of pervious surface: additional trees, low shrubs, and groundcover to help intercept runoff currently flowing unchecked into the gutter and storm system.


NOTE: All streetscape annotations shown below are referenced in the District's Public Realm Design Manual (June 2011). The manual defines "Public Parking" as the area between the sidewalk and property line devoted to public open space and greenery (within the public right-ofway). This space is part of the City's park and open space system and NOT intended for vehicular parking. Public space regulations that govern this area also apply to private property behind building restriction lines. These areas are often perceived as private landscapes that create a continuous park-like setting along public City streets.



LID STREETSCAPE TYPE 1: PLAN ENLARGEMENT



EXISTING VIEW: SIDEWALK NEAR METRO WEST STATION (LOOKING NORTH)



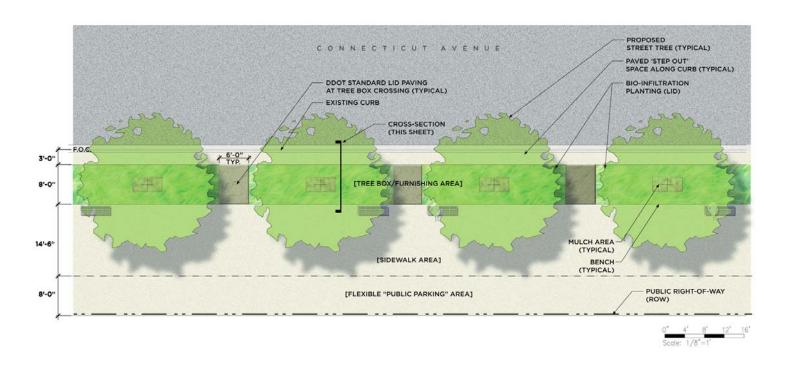
LID STREETSCAPE TYPE 1: CONCEPTUAL VISUALIZATION

SUMMARY

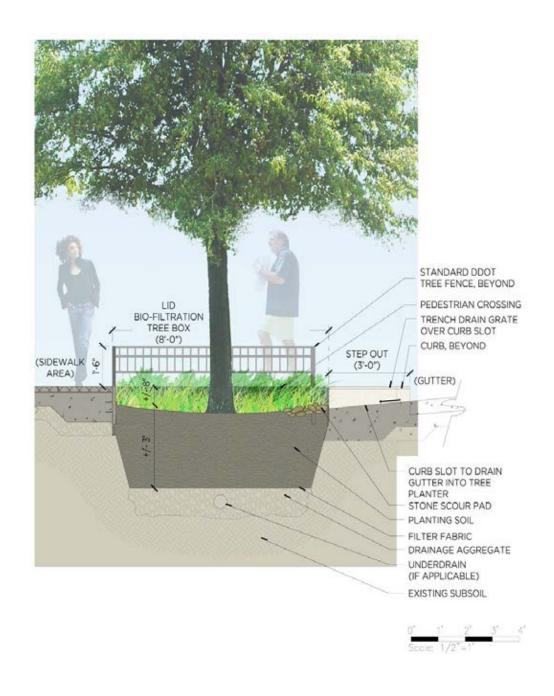
LID STREETSCAPE TYPE 2

Streetscape Type 2 (below) is applied to sections of the streetscape that have fewer existing trees or an increased potential for future redevelopment. For example, the streetscape in front of the future UDC Student Center Plaza has the opportunity to be improved as a result of the potential adjacent re-development.

In some cases, there is additional space available to implement LID Streetscape Type 2 if the streetscape is re-configured or re-aligned, as is illustrated in the Side Street Improvements Plan section (starting on page 50).



LID STREETSCAPE TYPE 2: PLAN ENLARGEMENT



LID STREETSCAPE TYPE 2: TYPICAL CROSS SECTION

SUMMARY

LID STREETSCAPE TYPE 3

Streetscape Type 3 is applied to areas where existing trees prevent the full excavation that is needed for advanced constructions of LID bio-filtration tree plantings (as is illustrated by Streetscape Type 2). Most Type 3 conditions occur in the Corporate Campus / Residential area of the corridor, which has 4-6' wide existing sidewalks and large existing street trees.

The existing lawn (shown below) between sidewalk and curb allows water to flow unchecked into the stormwater gutters along Connecticut Avenue.



EXISTING VIEW: RESIDENTIAL STREETSCAPE

LID STREETSCAPE TYPE 3: IMPROVED PLANTINGS

Improved plantings along the existing tree strip:

Replacing the existing lawn and carefully re-grading the soil with a concave cross section (where possible) would improve interception and filtering of runoff before entering into the stormwater system.



CONCEPTUAL VIEW: STREETSCAPE TYPE 'C' PLANTINGS

LID STREETSCAPE TYPE 3: IMPROVED PLANTINGS

CHAPTER 3: GUIDELINES & RECOMMENDATIONS SIDE STREET IMPROVEMENTS PLAN

Improvements to three (3) of the side streets along the west side of the study area are featured in this section, which can serve as models for other side streets in the study area. The pedestrian crossings at Veazey Terrace, Windom Place, and Yuma Street are detailed on the pages that follow. All recommendations utilize the proposed LID Streetscape Types 1, 2, and 3 as presented in the previous section.

PLAN KEY:

- SIDE STREET IMPROVEMENTS
- (10) VEAZEY TERRACE PEDESTRIAN CROSSING (See pages 52-53 for details)
- (11) WINDOM PLACE PEDESTRIAN CROSSING (See pages 54-55 for details)
- (12) YUMA STREET PEDESTRIAN CROSSING (See pages 56-57 for details)



SUMMARY:

VEAZEY TERRACE SIDE STREET IMPROVEMENTS

The existing sidewalk crossing at Veazey Terrace currently allows pedestrians to diagonally cut across three lanes of traffic, resulting in significant vehicular-pedestrian conflicts (see existing photo, below). The conceptual visualization (below) illustrates the potential to encourage pedestrians to cross along the sidewalk, thus creating fewer conflict points with vehicles. To reinforce this movement, LID bio-filtration plantings are suggested in the space acquired from the proposed removal of the solo vehicle turn lane onto Connecticut Avenue (turning south). Roadway engineering concepts are provided by Gorove/Slade in the Appendix.



EXISTING VIEW: VEAZEY TERRACE LOOKING NORTH




SIDE STREET IMPROVEMENTS: VEAZEY TERRACE





CONCEPTUAL VIEW: VEAZEY TERRACE LOOKING NORTH



EXISTING PHOTO: WINDOM PLACE LOOKING EAST TOWARD CONN. AVE.



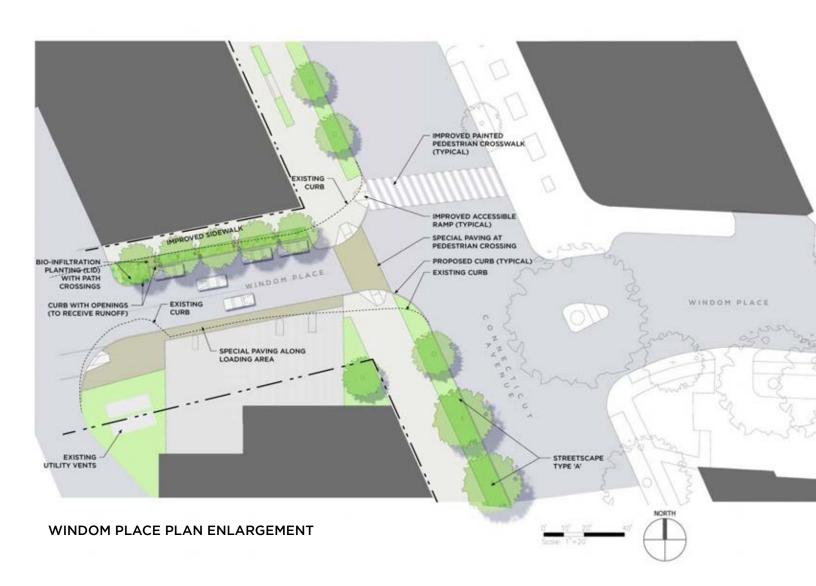
EXISTING PHOTO: WINDOM PLACE LOOKING WEST TOWARD UDC CAMPUS

SIDE STREET IMPROVEMENTS: WINDOM PLACE

SUMMARY:

WINDOM PLACE SIDE STREET IMPROVEMENTS

Windom Place has been designated as the "secondary pedestrian entry" to the University of the District of Columbia's campus (UDC Campus Development Plan 2011-2020, Exhibit 3.9.b). The existing photos (left) illustrate the streetscape issues observed along Windom Place. The proposed improvement plan (bottom) shows a consolidation of the streetscape, while still maintaining existing parallel parking and clear access for loading / unloading at the south building. Items added to the streetscape include: 1) LID bio-filtration planting with street trees along the parallel parking areas; and 2) demarcation of the pedestrian sidewalk along the loading area.



SIDE STREET IMPROVEMENTS: WINDOM PLACE

YUMA STREET SIDE STREET IMPROVEMENTS

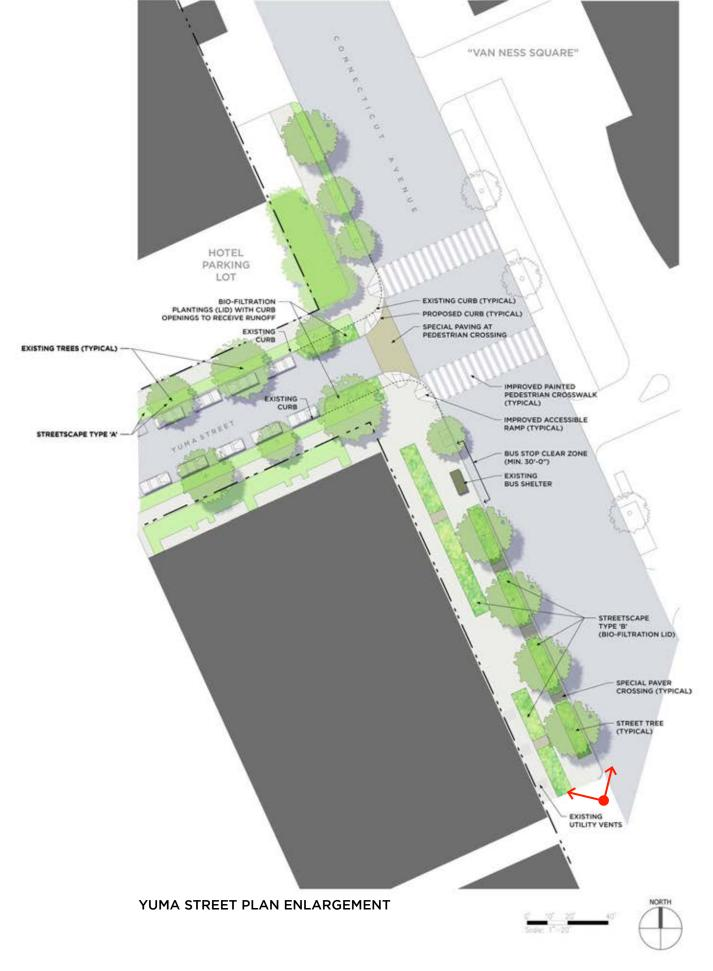
Based on the analysis provided on the Topography + Hydrology Map (see page 17), the majority of stormwater runoff collects in several curb inlets along Connecticut Avenue in the area adjacent to the Yuma Street intersection (see existing photo below). The proposed plan enlargement (right) capitalizes on this fact, and recommends applying LID Streetscape Type 2 within this area (see page 46). This LID bio-filtration approach would collect runoff and filter it before it enters into the several stormwater inlets currently located in this area.

Near the Yuma Street pedestrian crossing, adding a bumpout at the end of the existing parallel parking would offer another opportunity to collect and filter rainwater before emptying into the stream valley.



EXISTING PHOTO: LOOKING NORTH TOWARD YUMA STREET

SIDE STREET IMPROVEMENTS: YUMA STREET



SIDE STREET IMPROVEMENTS: YUMA STREET

CHAPTER 3: GUIDELINES & RECOMMENDATIONS PRIVATE PLAZA IMPROVEMENTS PLAN

Plazas within the study area are generally located on private property. The following pages provide recommendations for five of the privately owned plazas along the corridor (see Private Plaza Improvements Plan, right). Since most of the private plazas are located adjacent to streetscape improvements within the public right-of-way (ROW), the team has provided a list of general streetscape elements that could be added to the environment of each specific plaza in order to help increase use and enjoyment.

PLAN KEY:

- PRIVATE PLAZAS:
- 1 INTELSAT PARK GATEWAY
- 2 INTELSAT VAN NESS STREET ENTRANCE
- (3) METRO STATION WEST
- (4) METRO STATION EAST
- (5) VAN NESS SQUARE





SUMMARY: PRIVATE PLAZA #1 IMPROVEMENTS

The existing photo of Private Plaza #1 shows an abundance of paving near the entrance to Intelsat's corporate campus (above, bottom right). Due to the plazas location at the southern point of the study area, this space has the potential to become a stronger gateway into the Van Ness-UDC corridor. The addition of sculpture, seating, or plant features could help to enliven this space.



SCULPTURE



PLANT FEATURES

PRIVATE PLAZA #1: INTELSAT PARK GATEWAY OPPORTUNITIES FOR IMPROVEMENT



EXISTING PHOTO



SEATING AREAS



EXISTING PHOTO



SUMMARY: PRIVATE PLAZA #2 IMPROVEMENTS

The existing photo of Private Plaza #2 also shows an abundance of paving near the northeast entrance to Intelsat (above, bottom right). This plaza has potential to become a more active space, with its close proximity to UDC and the busy pedestrian crossing at Van Ness Street. The addition of temporary food vendors and outdoor tables for lunch meetings could help to invigorate this street corner. Permanent sculpture and seating could help to soften this generously paved plaza.



SCULPTURE

PRIVATE PLAZA #2: INTELSAT VAN NESS STREET ENTRANCE OPPORTUNITIES FOR IMPROVEMENT



EXISTING PHOTO: LOOKING NORTH




TEMPORARY FOOD VENDORS



SEATING AREAS



OUTDOOR DINING



EXISTING PHOTO: PLAZA ENTRANCE



SUMMARY: PRIVATE PLAZA #3 IMPROVEMENTS

The plaza at the west metro station entrance is very active during all hours of the day. The sphere sculptures shown in the existing photo (above) already provide a strong identity to this plaza and the Van Ness-UDC metro station. The addition of the following streetscape elements could help to improve the experience of being in this space: 1)Consolidated newspaper stands; 2) Pedestrian lighting for safety and increase use of restaurants and shops during evening hours; 3) Outdoor dining, seating areas, plant features, and improved paving can help to attract more people to the corridor.



CONSOLIDATED NEWSPAPER STAND

PRIVATE PLAZA #3: METRO STATION WEST OPPORTUNITIES FOR IMPROVEMENT



SEATING AREAS



EXISTING PHOTO: WEST METRO ENTRANCE



LIGHTING TO IMPROVE NIGHTLIFE



OUTDOOR DINING



IMPROVED PAVING



PLANT FEATURES



SUMMARY: PRIVATE PLAZA #4 IMPROVEMENTS

The plaza just outside Giant grocery store offers a great space in which to gather. The addition of the following streetscape elements could help to improve the experience of being in this space: 1) Flexible seating that allows residents to move into the shade or gather together for lunch; 2) Outdoor dining areas; 3) Consolidated newspaper stand near the metro entrance; and 4) Shade structures (temporary or permanent) to help protect users of the space during the Summer.


PRIVATE PLAZA #4: METRO STATION EAST OPPORTUNITIES FOR IMPROVEMENT



OUTDOOR DINING



FLEXIBLE SEATING



EXISTING PHOTO: AT EAST METRO ENTRANCE





CONSOLIDATED **NEWSPAPER STAND**



EXISTING PHOTO: LOOKING NORTH



SUMMARY: PRIVATE PLAZA #5 IMPROVEMENTS

The final private plaza within the study area is located at the Van Ness Square retail center. Although this plaza lacks an actual pedestrian plaza space, there are certain elements that could help to attract more retail shoppers, including: 1) seating areas and plant features located along the store fronts; 2) improved paving materials that provide a pedestrian feel; and 3) temporary food vendors or farmer's markets, which could help to highlight this retail center location.



SEATING AREAS

PRIVATE PLAZA #5: VAN NESS SQUARE OPPORTUNITIES FOR IMPROVEMENT



TEMPORARY FOOD VENDORS OR FARMER'S MARKETS



EXISTING PHOTO: LOOKING SOUTH



PLANT FEATURES



EXISTING PHOTO: LOOKING NORTH



IMPROVED PAVING

CHAPTER 3: GUIDELINES & RECOMMENDATIONS

CORRIDOR IMPROVEMENTS SUMMARY PLAN

The Corridor Improvements Summary Plan (right) consolidates all recommended improvements to the Streetscape (within the Right-of-Way), Private Plazas, and Side Streets as described on previous pages.

The goal of this study has been to define concepts and strategies for improving the streetscape environment along this section of Connecticut Avenue NW through the application of LID techniques and principles. This study does not provide detailed design or construction documentation.

During the next phase of design and implementation, DDOT will facilitate the development of technical design and engineering drawings that adapt to the various physical conditions along the corridor. DDOT is in the process of developing LID Streetscape standards for paving and stormwater management within public space. Until these standards are fully adopted by the District of Columbia, the incorporation of LID techniques into streetscape design will need to be considered and reviewed individually by DDOT staff.

PLAN KEY:

- PROPOSED UDC STUDENT CENTER BUILDING (BY OTHERS)
- PROPOSED UDC STUDENT CENTER PLAZA (BY OTHERS)
- CONNECTICUT AVENUE PEDESTRIAN CROSSING IMPROVEMENTS
- POTENTIAL 'GREEN' ALLEY

- SIDE STREET IMPROVEMENTS (SEE STREETSCAPE ENLARGEMENTS)
- 10 VEAZEY TERRACE
- (11) WINDOM PLACE
- 12 YUMA STREET
- --- PUBLIC RIGHT-OF-WAY (ROW)
- PRIVATE PLAZA IMPROVEMENTS
 (SEE PLAZA IMPROVEMENT BOARDS)
- 1 INTELSAT PARK GATEWAY
- ② INTELSAT VAN NESS STREET ENTRANCE
- METRO STATION WEST
- (4) METRO STATION EAST
- (5) VAN NESS SQUARE

LID STREETSCAPE IMPROVEMENTS (WITHIN THE RIGHT-OF-WAY)

LID STREETSCAPE TYPE 1:
TREE PIT PLANTING EXTENSIONS (previous map)

LID STREETSCAPE TYPE 2:
BIO-INFILTRATION PLANTING (LID) (previous map)

LID STREETSCAPE TYPE 3: IMPROVED LOW PLANTINGS (IN TREE STRIP) (previous map)

LID STREETSCAPE TYPE 3: IMPROVED LOW PLANTINGS - RESIDENTIAL (||||||||| previous map)

EXISTING TREES TO PRESERVE



CORRIDOR IMPROVEMENTS SUMMARY PLAN

APPENDIX

COMMENTS FROM STAKEHOLDER KICK-OFF MEETING #1: FEBRUARY 8, 2011

What do you value about the streetscapes and plazas in the Study Area?

- Trees are important
- Events: Farmer's Market, Neighborhood Expo, Energy Fair. The sense of having a community is feels stronger during these events.
- Outdoor café dining /seating
- 4. Public art spheres
- 5. Seating by Metro escalator
- 6. Bike share program
- 7. Soapstone Valley Park
- 8. Potential of UDC as an important destination along Conn. Ave.
- Bus stop shelters (Metro) good "clear zones" getting on/off bus.
- 10. Plantings in the residential areas
- 11. Intelsat grounds are nice
- 12. Continuous sidewalks

II. What do you dislike about the streetscapes and plazas in the Study Area?

- Architecture is unappealing
- 2. Need more quality retail and restaurants
- High business turn-over
- 4. Plazas and retail are of low quality
- 5. Retail adjacent to plazas are uninviting
- Not a destination now: lacks vibrancy
- 7. No attractive places to gather, "sense of community" space
- Paved plazas lack shade in summer create heat islands
- 9. Too much paving at UDC plaza
- 10. Entrance plaza to UDC is not inviting
- 11. NE corner of Veazey / Conn. Ave lacks corner presence and access
- Lack of benches
- 13. Lack of green space
- 14. Unlevel sidewalks create tripping hazards
- Brick repairs are replaced with asphalt
- 16. Signage is inadequate: for pedestrians and traffic lane transitions
- Parking for school buses is inadequate
- 18. Parking spaces for visitors is inadequate
- 19. Trees are stressed: planted area is too small
- 20. Tree boxes conflict with bus stop locations leads to trampled plants
- 21. Newspaper boxes are unattractive
- 22. Newspaper stands block access to Giant Plaza
- 23. Pedestrian street crossings are not timed properly for elderly residents
- Sphere sculptures create a physical obstacle
- 25. Bike access to/from Metro needs improvement
- 26. Street grid is not continuous frustrating access to adjacent neighborhoods
- 27. Poor access to Soapstone Park
- 28. Too quiet at night. Night time entertainment venues would help.
- 29. Too many 'missing teeth' no clear continuity along the streetscape

III. Are there any short-term improvements that can be made in the Study Area?

- Add a fountain at UDC plaza
- 2. Add benches to help improve "sense of community"
- 3. Add more planting and trees
- 4. LID improvements, including rain gardens and vertical gardens
- 5. Add secured bike lockers near Metro
- 6. Study bus stop locations
- 7. Parking could be studied
- 8. Improve paving maintenance program
- 9. Strive toward a more cohesive public realm
- 10. Connect activities/events in the UDC plaza with the UDC Theatre group
- 11. UDC performance group marketing to the surrounding community
- 12. Add more public art (sculpture)
- Strengthen space for temporary events, such as the Farmer's Market, etc.
- 14. Strengthen Metro plaza areas as a "neighborhood center" with a defined green space
- 15. Promote night time events
- 16. Design newspaper boxes to be more attractive
- 17. Improve tree planters by connecting root zone (Casey Tree Root Grid System)
- 18. Tree fencing for existing and future tree box protection
- 19. Improve community signage / wayfinding
- 20. Improve access to Soapstone Park
- 21. Improve alleyways for better pedestrian and bike access along corridor
- 22. Improve pedestrian crossings at Veazey Terrace intersection
- 23. Lighting improvements
- 24. Rename Metro stop to "Forrest Hills / UDC"
- 25. Eliminate the reversible lane on Conn. Ave.
- 26. Promote use of sustainable green roof materials, such as "aqualock."
- 27. Create incentives to help fill vacant retail space

IV. Have you seen any successful examples from other locations that might be applicable here?

- Chevy Chase retail area benches
- 2. Bethesda Row (Barnes and Noble fountain space)
- 3. Southwest Waterfront LID treatments
- 4. Cleveland Park Retail and lighting (cut-off fixture)
- Upper Connecticut Ave. nightlife
- 6. Groundhouse Theater in Bethesda: a destination theatre
- George Washington University (Lighting and signage at Foggy Bottom)
- 8. Dupont Circle (Chess tables, benches, water features, plantings)
- 9. Meridian Hill Park (events every weekend, soccer, drummers)
- 10. Adams Morgan nightlife
- 11. Old Town Alexandria Fountain, Farmer's market

COMMENTS FROM CHARRETTE MEETING #2: MARCH 14, 2011

1. Overall Streetscape Environment

- a. Streetscape design should exhibit uniformity of materials
- Improve overall appearance of the public realm
- c. Create spaces for people to gather and dine out in retail areas
- d. Cultural tourism comm. guidelines for signs like downtown district
- e. Eclectic vs. Continuity: build upon eclecticism of various landowners
- f. Upgrade temp repair of brick plazas that have tar/asphalt
- g. Improve streetscape from Yuma to Albemarle St.
- h. Raised planters are bothersome

2. LID Streetscape Opportunities

- a. Want to create a "Street design that improves our streams"
- Consider a meandering type streetscape (while preserving existing trees and working around utilities)
- c. Think Education / Interpretation in streetscape
- d. Collection of roof drainage / runoff to cisterns
- e. Think "Riversmart" Retail/Commercial demonstration area
 - i. UDC doing green roof (LEED Platinum)
 - ii. Replace lost canopy from UDC Plaza
- f. "Green Wall" opportunities
- g. Streets are too wide. Opps for rain gardens
- h. Area 'C': Retail corridor theme
 - i. Cistern system for car wash
 - ii. Education / Interpretation in area to describe LID stories
 - iii. Watershed Stories: Soapstone Park
 - iv. Breezes in Summer from the West
- Curbside LID may not work at Windom
- j. Thematic Concepts for Area C:
 - i. Rain gardens
 - ii. Pavers in meandering pattern
 - iii. Color in concrete
 - iv. Bricks may not be a good material
 - v. Porous paving: concrete, pavers
 - vi. Protect existing trees
 - vii. Research:
 - 1. Soil characteristics
 - Depth to groundwater

Street Trees

- a. Improve habitat for growing trees
- b. Tree planting strips
 - i. Accommodate people leaving parked cars wanting to cross planted areas
- Casey trees Brookland has no crossing
- d. Protect all existing trees
 - Leland Ave / SF (Rebecca Stack to send job)- Used LID as a placemaker (undulating seating)
- e. Enlarge existing tree boxes for increased sustainability
 - 6' min. wide walking space, 8' is ideal. GT BID is 6'
- f. Casey Trees check online inventory of trees for Conn Ave
 - i. Check manual on LIS tree design
 - Silva Cells
 - 2. Tree boxes

- Streetscape Signage / Furnishings
 - a. Need for vertical signage to direct pedestrians to cross underground at Metro Station escalators, for safety purposes. Yellow markings on the sidewalk.
 - b. Unattractive newspaper boxes / upgrade
- Roadway Design / Traffic Issues
 - a. No bumpouts in Conn Ave, but possibly on side streets
 - b. Parking is a big issue, but don't go down this alley
 - c. Upgrade Van Ness Street median
 - d. Crossing at Windom Place is dangerous look at DDOT study (timing of ped lights)
- 6. Pedestrian / Bike lanes
 - a. Add secured bike lockers in adjacent underground parking garages
 - b. DDOT Report: Anna Chamberlin
 - i. Rock Creek West II Livability Study. Addressed bike network in the area.
 - ii. Remove reversible lane slow traffic
 - iii. Charrows?
- 7. Daylighting utilities
 - a. NPS is against new outfalls into stream valley ("Rabid Resistance")
- 8. Storefront (Retail) Improvements
 - a. Attract art-oriented retail, boutiques, and new types of retail
 - b. Opportunity to improve awnings at stores
 - i. Sun, rain, snow protection
 - ii. Placemaking
 - iii. Think metal to collect runoff
 - c. Commercial façade improvements:
 - i. Existing are "disgusting"
 - ii. Acacia restaurant is a good example
 - iii. Starbucks is doing well
 - iv. Lot of density
 - v. Think of ways to encourage desired used?
 - d. DC grants go for Main Street improvements
- Maintenance
 - a. Individual land owners maintain their property
 - b. Would a BID be appropriate? Probably not feasible.
 - c. UDG general counsel could address issue of maintenance for the study area.

2010 COMPREHENSIVE PLAN: GOALS, POLICIES, AND ACTIONS

The Comprehensive Plan is a general policy document that provides overall guidance for future planning and development of the city. The first Comprehensive Plan was adopted in 1984 and 1985. The plan is updated periodically, most recently in 2010. The Plan can be found on the DC Office of Planning's website at www.planning.dc.gov. This section includes policies from the Comprehensive Plan that are relevant to public space.

- Policy E-1.1.1: Street Tree Planting and Maintenance: Plant and maintain street trees in all parts of the city, particularly in areas where existing tree cover has been reduced over the last 30 years. Recognize the importance of trees in providing shade, reducing energy costs, improving air and water quality, providing urban habitat, absorbing noise, and creating economic and aesthetic value in the District's neighborhoods. 603.4
- Policy E-1.1.3: Landscaping: Encourage the use of landscaping to beautify the city, enhance streets and public spaces, reduce storm water runoff, and create a stronger sense of character and identity. 603.7
- Policy E-3.1.1: Maximizing Permeable Surfaces: Encourage the use of permeable materials for parking lots, driveways, walkways, and other paved surfaces as a way to absorb storm water and reduce urban runoff. 613.2
- Policy E-1.3.2: Grading and Vegetation Removal: Encourage the retention of natural vegetation and topography on new development sites. Grading of hillside sites should be minimized and graded slopes should be quickly re-vegetated for stabilization.605.3
- Policy LU-2.4.10: Use of Public Space within Commercial Centers: Carefully manage the use of sidewalks and other public spaces within commercial districts to avoid pedestrian obstructions and to provide an attractive and accessible environment for shoppers. Where feasible, the development of outdoor sidewalks cafés, flower stands, and similar uses which "animate" the street should be encouraged. Conversely, the enclosure of outdoor sidewalk space with permanent structures should generally be discouraged. 312.14
- Policy T-2.3.1: Better Integration of Bicycle and Pedestrian Planning: Integrate bicycle and pedestrian planning and safety considerations more fully into the planning and design of District roads, transit facilities, public buildings, and parks. 409.8
- Policy T-2.4.1: Pedestrian Network: Develop, maintain, and improve pedestrian facilities. Improve the city's sidewalk system to form a network that links residents across the city. 410.5
- Policy T-2.4.2: Pedestrian Safety: Improve safety and security at key pedestrian nodes throughout the city. Use a variety of techniques to improve pedestrian safety, including textured or clearly marked and raised pedestrian crossings, pedestrian-actuated signal push buttons, and pedestrian count-down signals. 410.6
- **Policy T-2.4.3: Traffic Calming**: Continue to address traffic-related safety issues through carefully considered traffic calming measures. 410.7
- Policy T-2.4.4: Sidewalk Obstructions: Locate sidewalk cafés and other intrusions into the sidewalk so that they do not present impediments to safe and efficient pedestrian passage. Maintain sidewalk surfaces and elevations so that disabled or elderly pedestrians can safely use them. 410.8
- Policy UD-1.2.1: Respecting Natural Features in Development: Respect and perpetuate the natural features of Washington's landscape. In low-density, wooded or hilly areas, new construction should preserve natural features rather than altering them to accomodate development. Density in such areas should be limited and setbacks should be provided as needed to protect natural features such as streams and wetlands. Where appropriate, clustering development should be considered as a way to protect natural resources. 904.3

- Policy UD-1.4.1: Avenues/Boulevards and Urban Form: Use Washington's major avenues/boulevards as a way to reinforce the form and identity of the city, connect its neighborhoods, and improve its aesthetic and visual character. Focus improvement efforts on avenues/boulevards in emerging neighborhoods, particularly those that provide important gateways or view corridors within the city. 906.6
- Policy UD-1.4.2: City Gateways: Create more distinctive and memorable gateways at points of entry to the city, and points of entry to individual neighborhoods and neighborhood centers. Gateways should provide a sense of transition and arrival, and should be designed to make a strong and positive visual impact. 906.7
- Policy UD-1.4.3: Avenue/Boulevard Vistas and View Corridors: Protect views and view corridors along avenues/boulevards, particularly along streets that terminate at important civic monuments or that frame distant landmarks. Vistas along such streets should be accentuated by creating more well-defined street walls, improving landscaping, and requiring the highest architectural quality as development takes place. (See Figure 9.7). 906.9
- Policy UD-1.4.5: Priority Avenues/Boulevards: Focus the city's avenue/boulevard design improvements on historically important or symbolic streets that suffer from poor aesthetic conditions.
- Policy UD-3.1.1: Improving Streetscape Design: Improve the appearance and identity of the District's streets through the design of street lights, paved surfaces, landscaped areas, bus shelters, street "furniture", and adjacent building façades. 913.7
- Policy UD-3.1.2: Management of Sidewalk Space: Preserve the characteristically wide sidewalks of Washington's commercial districts. Sidewalk space should be managed in a way that promotes pedestrian safety, efficiency, comfort, and provides adequate space for tree boxes. Sidewalks should enhance the visual character of streets, with landscaping and buffer planting used to reduce the impacts of vehicle traffic. 913.8
- Policy UD-3.1.3: Streetscape Design and Street Function: Use variations in lighting and landscaping to highlight and clarify the function of different streets. The design features of streets should make the city's circulation system easier to navigate and understand for residents and visitors. 913.9
- Policy UD-3.1.7: Improving the Street Environment: Create attractive and interesting commercial streetscapes by promoting ground level retail and desirable street activities, making walking more comfortable and convenient, ensuring that sidewalks are wide enough to accommodate pedestrian traffic, minimizing curb cuts and driveways, and avoiding windowless facades and gaps in the street wall. 913.14
- Policy UD-3.1.8: Neighborhood Public Space: Provide urban squares, public plazas, and similar areas that stimulate vibrant pedestrian street life and provide a focus for community activities. Encourage the "activation" of such spaces through the design of adjacent structures, for example, through the location of shop entrances, window displays, awnings, and outdoor dining areas. 913.15
- Policy UD-3.1.10: Sidewalk Cafés: Discourage the enclosure of sidewalk cafés in a manner that effectively transforms them into indoor floor space. The design of sidewalk cafés should be compatible with the architectural qualities of the adjoining buildings, should compliment the street environment, and should not impede pedestrian movement. 913.17
- Policy UD-3.1.11: Private Sector Streetscape Improvements: As appropriate and necessary, require streetscape improvements by the private sector in conjunction with development or renovation of adjacent properties. 913.18



EXISTING UTILITY PLAN (PROVIDED BY DDOE)

• <all other values> Subtype Subtype Catch Basin -- <all other values> Subtype -- Sanitary/Storm Sewer

Catch Basin — Sanitary/Storm Sewer
 Sewer Outfall — SewerLines_Storm_Ln

Sewer Manhole

<all other values>
Subtype
Manhole

Source:

District Department of the Environment

Prepared by: DDOE WPD





NOTE: The conceptual sketch as shown above does not represent the most current proposed plaza design (2/24/11).

PROPOSED UDC STUDENT CENTER PLAZA (PROVIDED BY LAI)

